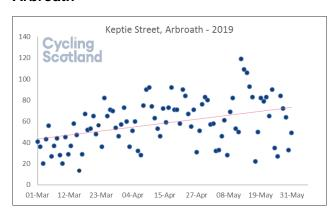
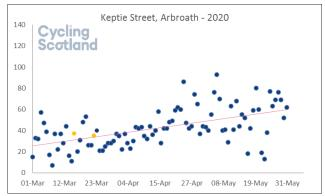


Cycling rates during Covid-19

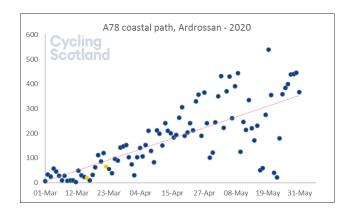
March to May 2020 for all counters* in National Monitoring Framework. Orange points indicate 16 March (social distancing announcement) and 23 March (lockdown).

Arbroath

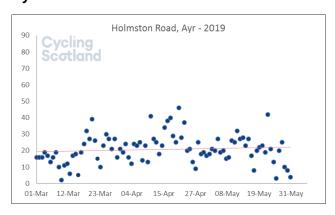


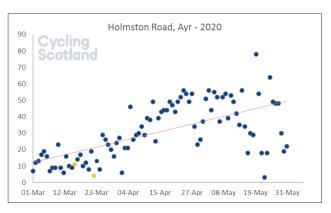


Ardrossan



Ayr

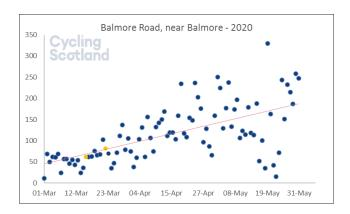




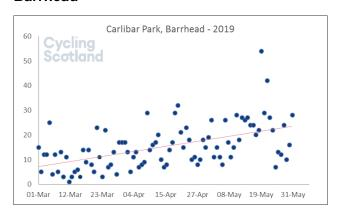
^{*}Of the 60 counters in the National Monitoring Framework, data is shown for 54 here. There are two counters currently undergoing maintenance, 1 counter offline due to malfunction, and 3 counters not included due to data validation required. Comparisons are drawn between 2020 and 2019 where the data is available.

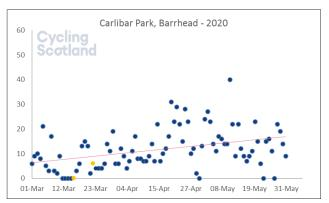


Balmore

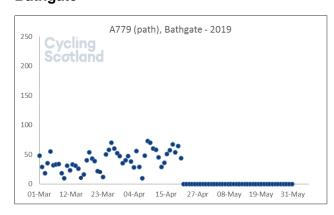


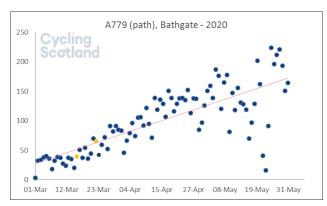
Barrhead





Bathgate

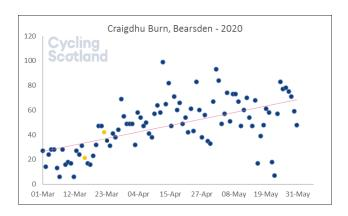




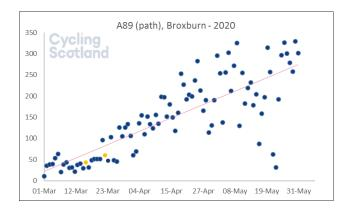
Counter taken offline from 21 April 2019 for maintenance



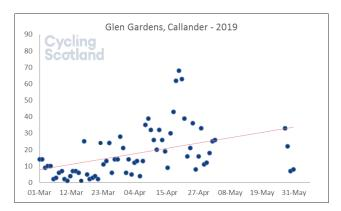
Bearsden

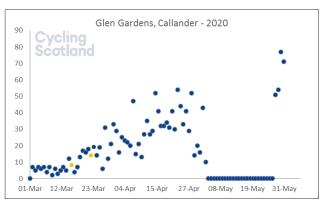


Broxburn



Callander

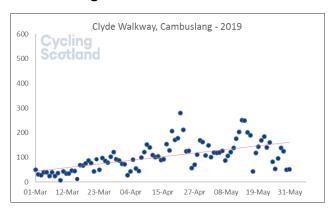


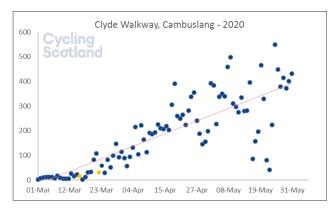


Counter taken offline during May 2020 for maintenance

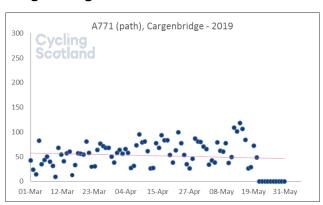


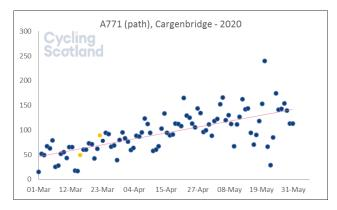
Cambuslang





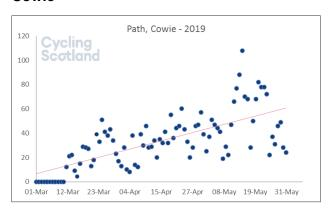
Cargenbridge

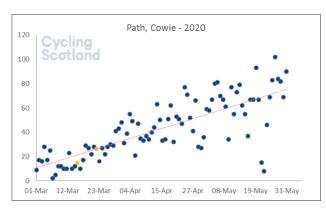




Counter offline since 21 May 2020

Cowie

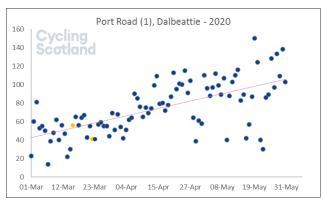


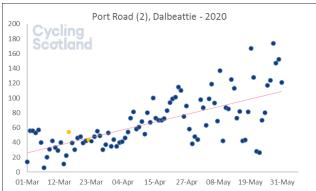


Counter installation date 12 March 2019

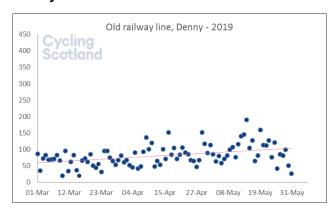


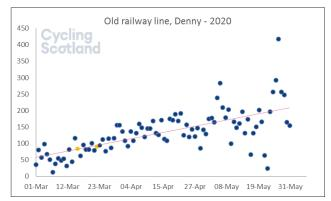
Dalbeattie

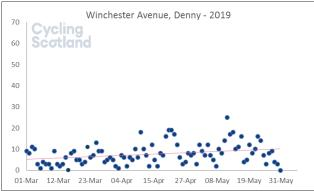


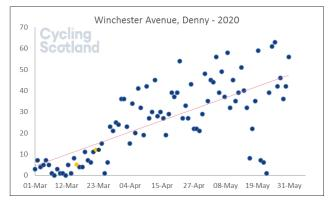


Denny



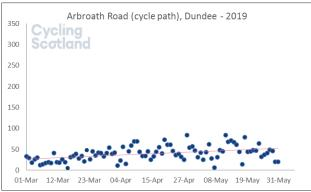




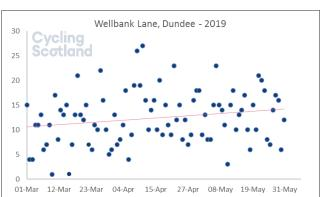


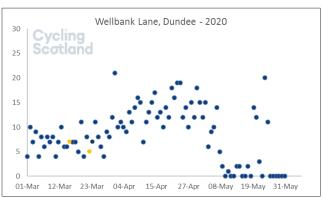


Dundee

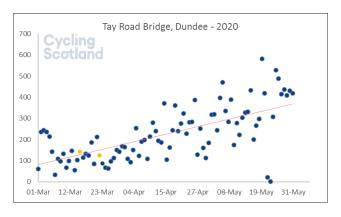




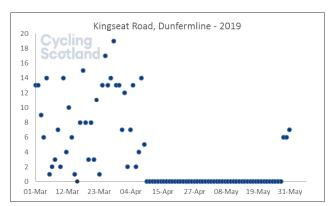


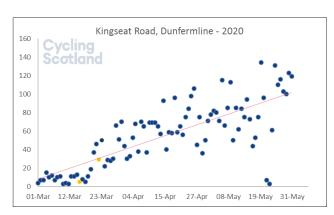


Counter offline during May 2020



Dunfermline

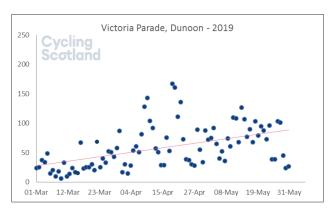




Counter taken offline from 9 April for maintenance

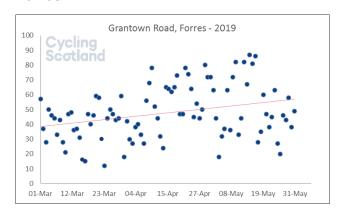


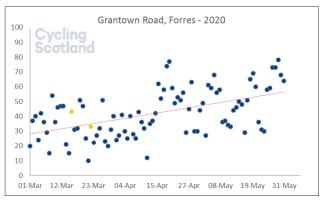
Dunoon





Forres





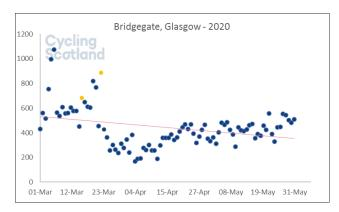
Girvan



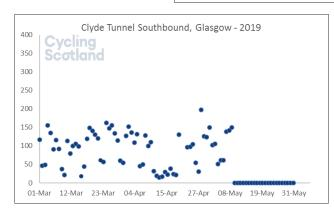


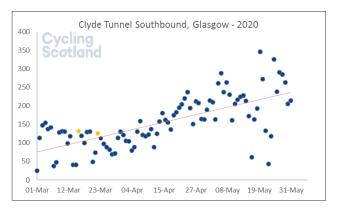


Glasgow







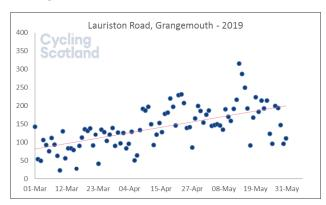


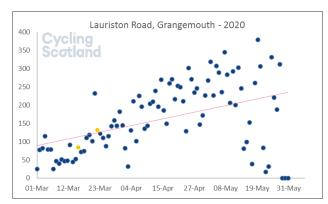
Counter offline during May 2019



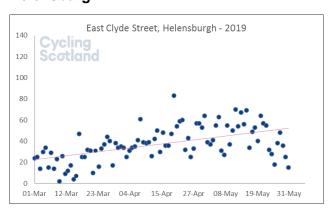


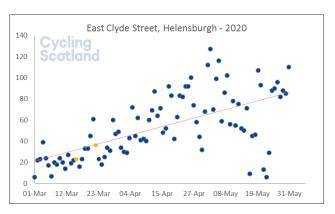
Grangemouth



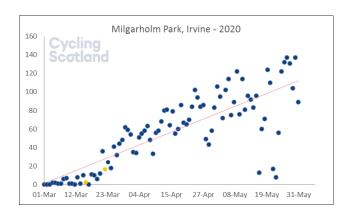


Helensburgh



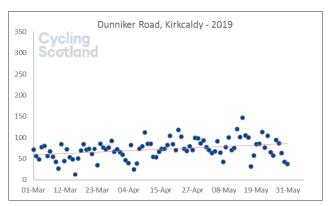


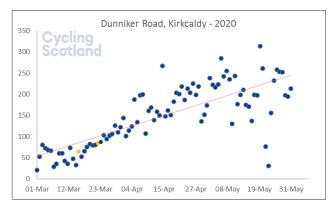
Irvine



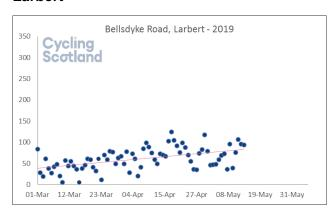


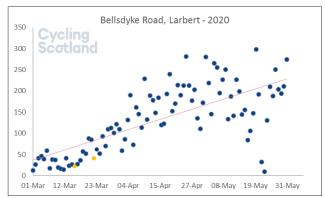
Kirkcaldy



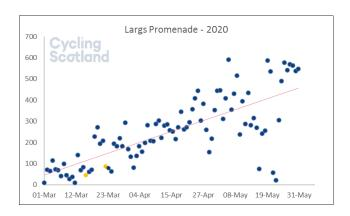


Larbert



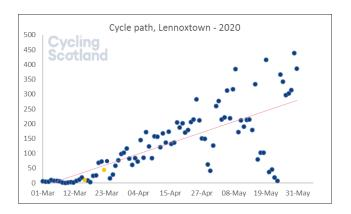


Largs



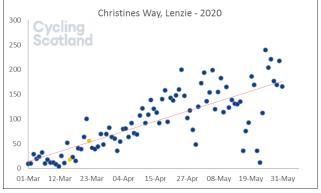


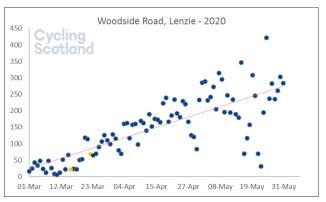
Lennoxtown



Lenzie

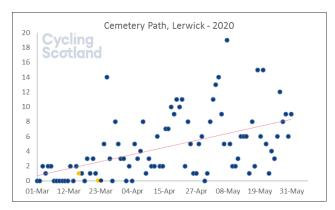


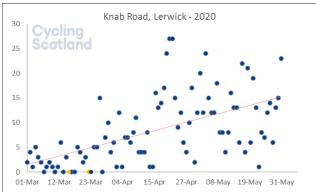


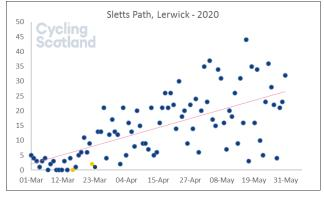


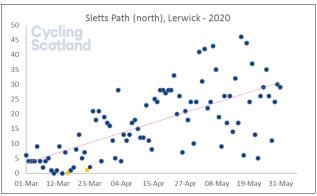


Lerwick



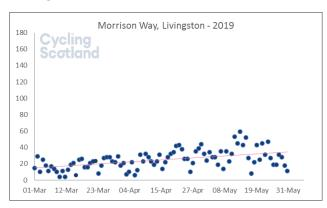






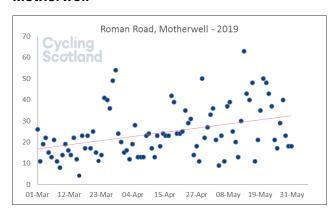


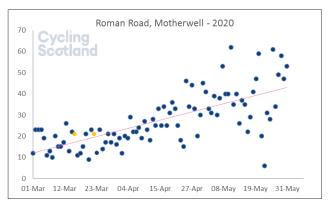
Livingston



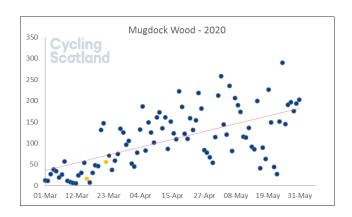


Motherwell



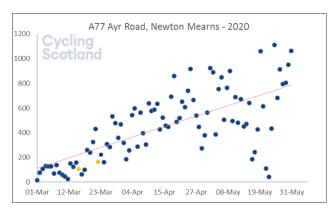


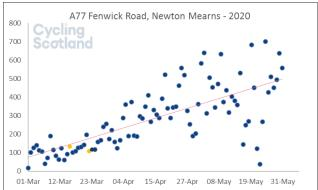
Mugdock Wood

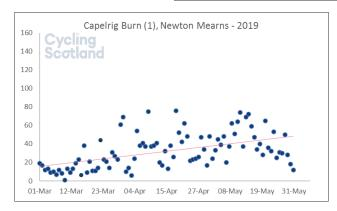


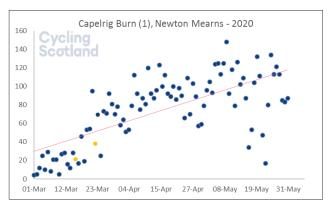


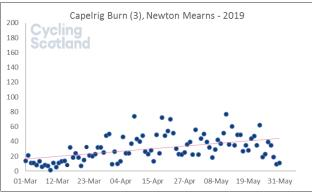
Newton Mearns

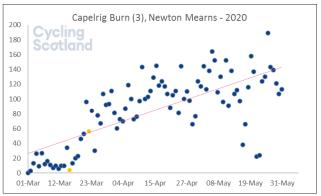






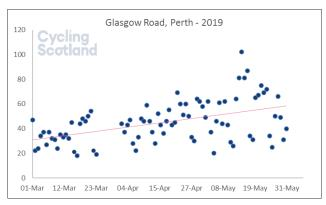


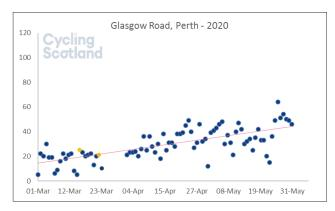


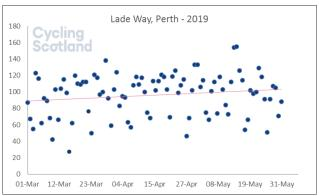


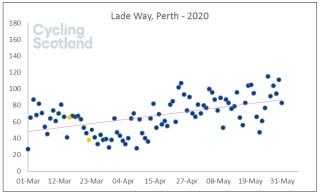


Perth

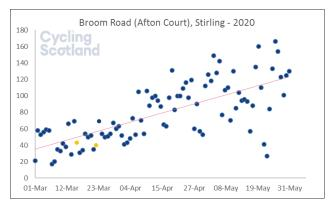


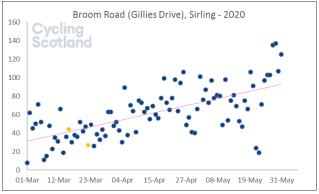




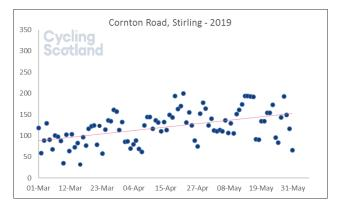


Stirling















Bar charts show total cycle counts in March to May 2019 compared with 2020 where data is available

